

www.skillsandgrowth.co.uk

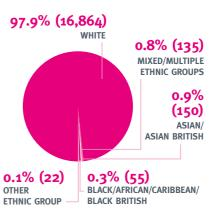
# A Cheshire East Council Company STRATEGIC BUSINESSES KEY large companies with a high profile in the area Bakkavor Bread Chatwins (Head Office) F J Need (Foods) H J Lea Oakes Joseph Heler Nantwich Veterinary Group Rookery Hall Hotel South Cheshire Clinical Commissioning Group **Brine Leas School** Malbank School and Sixth Form College (10) **♯CAREERS**& **ENTERPRISE** Cheshire East

#### RESIDENT POPULATION

By gender and age.

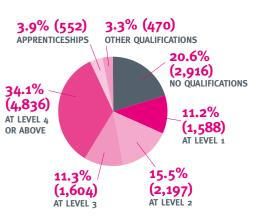
POPULATION COUNT - ALL AGES -					
Males	8,312	48.3%			
emales	8,914	51.7%			
Age o to 15	3,063	17.8%			
Age 16 to 64	10,567	61.3%			
Age 65 and above	3,596	20.9%			
Age 16 to 17	395	2.3%			
Age 18 to 19	351	2.0%			
Age 20 to 24	832	4.8%			





## **OUALIFICATIONS**

Highest qualification held by residents aged 16 and above.



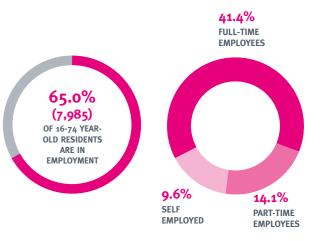
### **EMPLOYMENT**



## SCHOOL PUPIL FORECAST FOR THE **NANTWICH AREA**

ACADEMIC AGE	2019	2020	2021	2022	2023
Academic Years 7 - 11 (11/16 year olds)	2,206	2,263	2,308	2,357	2,393
Year 12 (16/17 year olds)	231	258	257	264	276
Year 13 (17/18 year olds)	204	212	237	238	245
Total forecast numbers	2,641	2,733	2,802	2,859	2,914

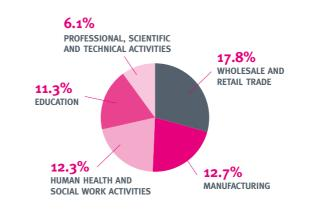
\*based on the forecasts submitted to the DfE in the 2018 School Capacity collection.



NUMBER OF 16-74 YEAR-OLD RESIDENTS WHO ARE			
Full-time employees	5,082		
Part-time employees	1,729		
Self employed	1,174		

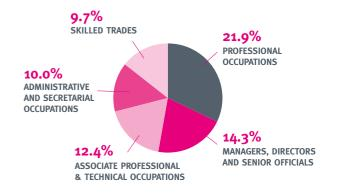
### TOP EMPLOYMENT SECTORS

SECTOR COUNT - AGES 16 TO 74		
Wholesale & retail trade; repair of motor vehicles and motor cycles	1,475	17.8%
Manufacturing	1,051	12.7%
Human health and social work activities	1,021	12.3%
Education	934	11.3%
Professional, scientific and technical activities	501	6.1%



## **TOP 5 OCCUPATIONS**

OCCUPATION COUNT - AGES 16 TO 74				
Professional Occupations	1,807	21.9%		
Managers, directors and senior officials	1,185	14.3%		
Associate professional and technical occupations	1,027	12.4%		
Administrative and secretarial occupations	823	10.0%		
Skilled trades occupations	806	9.7%		



Figures are sourced from the 2011 Census using NOMIS Local Area Reports; except for the school pupil forecast for the Nantwich area